Australian New Urbanism in Practice

&

An introduction to the Australian New Urbanism Projects Book

Wendy Morris
Ecologically Sustainable Design
esdesign@netspace.net.au



What is New Urbanism?

... a built environment which is diverse in use and population, scaled for the pedestrian, and capable of accommodating the automobile and mass transit...

... a well-defined public realm which is responsive to site features and ecology, and supported by an architecture reflecting the climate and culture of the region...

... fine-grained mixed use town and neighbourhood centres with a variety of higher density housing in proximity....

... a highly-interconnected street network, with sophisticated traffic management to provide safety and comfort for pedestrians, cyclists and transit-users....

...when applied at the regional, as well as local scale, provides a basis for comprehensive sustainable growth management





Origins and Evolution of New Urbanism



Australian Involvement in the Emergence of New Urbanism


Late 80's/early 90's..... Governments' exploring urban consolidation. Emerging concern about suburban sprawl. Extensive number of design workshops applying 'Responsive Environments' principles with Paul Murrain and others from Oxford, UK.....





1992 Cranbourne Charrette (led by CK) and Bayside Charrette (led by PM) - first two charrettes - applying New Urbanist principles to both an urban extension and an urban infill site.

1993/4.... CNU I in Alexandria USA; WM and Andrew McCutcheon (former Minister for Planning in Victoria) as active participants.

1994.... 'The New Urbanism - towards an Architecture of Community', by Peter Katz published in USA. "White picket fence" image.







Australian Involvement in the Emergence of New Urbanism

1995.... CNU Charter finalised and signed at CNU IV at Charleston, USA. Several Australians are signatories.

1995.... 'AMCORD 95' released by Commonwealth Government, with direct reference to New Urbanist principles as a contribution to transforming suburban sprawl. Better Cities Program is key urban regeneration catalyst.

1995/96... 'Get Railed' - national TOD principles tour featuring Peter Calthorpe as key speaker. Andres Duany & Peter Katz also visit as speakers.

1997.... WA Government publishes first edition of the *Liveable Neighbourhoods Code*, as an optional alternative code for urban extensions. WA is already taking a strong lead in the move away from sprawl, with several projects already under construction.

2000.... The book 'Charter of the New Urbanism' published in USA by CNU, to explain the 27 Charter principles. WM writes on a key regional structure principle, in acknowledgement of Australia's leading work at this scale.

Australian Involvement in the Emergence of New Urbanism

2001.... First Australian and New Zealand New Urbanism Congress held in Melbourne, over four days with 400 attendees.

2003.... First *Urbanism Down Under* Conference held in Auckland NZ, covering both New Urbanism and a broader urban design agenda.


2004.... Australian Council For New Urbanism (ACNU) informally established by key New Urbanist practitioners in Australia.

2004..... Over the last three years, State Government planning agencies have adopted significant Sustainable Growth Management Strategies for Melbourne, Perth, Sydney and most recently, Brisbane.

2005.... Now! The ACNU Second Australian New Urbanism Congress, and publication of 'Australian New Urbanism - A Guide To Projects'.

The Australian New Urbanism Projects Book Statistics

- State-by state, alphabetical order, sixty-five projects in total. Overview and CNU Charter.
- Compiled by ESD on behalf of ACNU.
 Sponsored by eight design firms.
- Each has a description of the project and details of developer/client, design and technical consultants, size, type and implementation status.
- A key purpose is to provide directions to get to projects.... to encourage visits to the rapidlyexpanding amount of built product.
- Also covers some key codes and strategies.
- Definitely a First Edition! Only 1000 printed. We hope to see these all gone soon, so a Second Edition can be produced soon.



Typical Project Information

MAJOR TEORRESAL CONSULTANTS: TWIC Priced Massocrati & Rosero

PROMOTISES: And 200 No. on any epitial cursions good removable; than 3000 cursions with willings continue, good to be one.

manufacturation contribe Manufacturation Flore and Development Control Flore and Development Control Flore and Development Control Flore and Development Control Flore States and Development Control Flore States and Development Control Flore States and Control Flore State

Gregory CSA Stormant web or Sydory of Committee Pand (Ho-one First Fand Sydney Miss (50 6-0 1-3, Wen Horde)





South Hoxton Park



The south License was for the author cheeding of the Linespect unbeauties, which has being all a complete processing with the wife form pains of the feature treatment and have the obligate, the man libraries occasional in a "stating" or the adapt of south Western System's agreed, with a delived entry stress possessment gaves spare (commonly), a default beautiful college control. I make which object that meeting published, anaboute.

this is the firm part in the implementation of alternool councils among asserts Shakey, whether to be believed by Schmisson Paul and Variange. The cycle site is, the many in Wierens Sydney, bold in many small renal puresh. The glan has been produced for the cornel, to enable land, resemblation and to enture that a highly inforcemented stood autwork, together with a mixed use centre, can be produced.

- compact whose of large with Some-on cooper of result, organization animal-toand in give, demoty constituted in a street based contra with a way strong place-based public domain.
- up to choose, and aportionals will be control or and amond the voltage centre, with the central wavecourse as a feature.

 como supported by conventration of molecular economy on diagonal code.
- Highly responded to environmental news including well-sensitive design.
- unless sufficied willings staff combined, with a thought passer to willings orders. Street has all orders and the seal material anguing of
- Community facilities on ground floor of propered mixed-use buildings, when responds to search, country still of hand on merchips and retained is storic name

Marlston Hill and Waterfront Bunbury, Western Australia

DEVELOPER

MAJOR DESIGN CONSULTANTS: Textor Burnil Borneti. Jones Coultry Young

MAJOR TECHNICAL CONSULTANTS: GHD, Blackwell & Associates. Sincial: Knight Marz

Urban regeneration for residential and mixed two

PROJECT NOT 15 hoctores

IMPLEMENTATION STATUS: constructors.

LOCATION

Two hours south of Perth. at north and of Stunbury CSID. Adjacent to Koomberus Bay off Casparens Deva. North and of Victoria St.

EXECUTE INFORMATION www.liandogspupons.eu







The site is located on a peninsula immediately north of the Bunbury CBD adjacent to both Koombana Bay and the Indian Ocean.

The Pracision Hill and Waterfront project involved the redovslopment and rehabilitation of a port-related industrial area, which comprised pearel tankers, sewerage farm, oil tanker and railways. The objective in developing Mariston Hill was to create a Fort Village atmosphere with the association of port and marina activity in Koombana Bay being considered to be a positive attribute, similar to Fremantle.

The Structure Plan provided the framework for residential development indicating the main access roads, public open space and residential density. The radiating street patterns respond to the hill formation, dominated by the existing lookout and act as a termination point to Victoria Street, a key CBO street. The houses have views orientated towards Ecombana Bay, offering northern orientation and protection from prevailing south-west winds. The waterfront mixed use development is on the sheltered eastern

The Government is now investigating transforming the Bunbury Outer Harbour (north of Markton Mill) from an ageing industrial site into a world-class waterside development. Preliminary investigations in 2004 suggest that redevelopment of the Bunbury Outer Harbour could include a mix of tourism, residential, retail and commercial development opportunities. A significant feature of the redevelopment would be the return of public access to 5km of prime waterfront land.

Special Features

Key attributes of the Mariston Hill project include:

- Seamless extension of the Bunbury CBD street grid over previously port land.
- Extends the fine grain commercial, mixed use character of the existing CBD.

By incorporating traditional relationships of built form to streetscapes, with an understanding of contemporary architecture, the project helps to reunite Bunbury with its harbourfront.

Bi









Australian New Urbanism - An Overview of Progress

Major Urban Infill Sites

Beacon Cove

Port Melbourne, Victoria

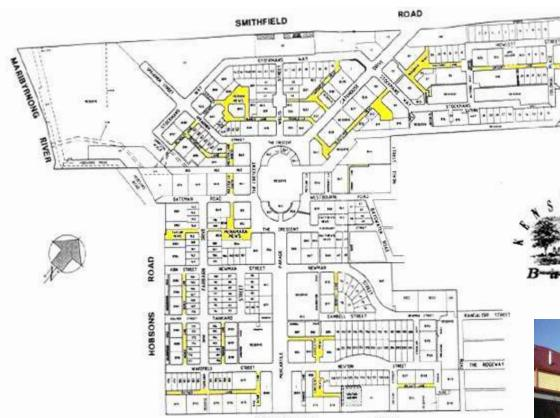
A controversial government-owned infill site that catalysed medium rise development in inner Melbourne. New public waterfront and village node.








Kensington Banks Melbourne, Victoria





Former saleyards site. Very dense terrace development with lanes, studios and home-based businesses, and retained heritage landscape. Government-led initiative... with flooding problems solved off-site.



Subi Centro

Subiaco, Perth, WA


Former industrial.
New station, and
Rokeby Rd retail
anchor. Extensive new
commercial/office
development, lots of
terrace housing and
some live-works.
Redevelopment
Authority.











Claisebrook Village

East Perth, WA







Former contaminated industrial site. Done by a Redevelopment Agency. Now a major new mixed use inner urban community.

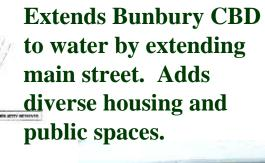
Great urban art & public spaces.





Marleston Hill

Bunbury, WA









Hunterford

NW Sydney, NSW

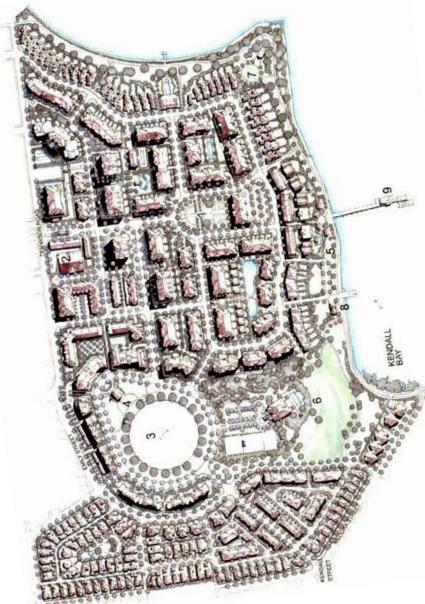


Landcom-led dense and diverse housing infill site north of Parramatta. **Excellent application of design** guidelines. Rear lanes and studios.





Breakfast Point Concord, Sydney, NSW





A dense residential infill of mainly apartments on a former gasworks site on Sydney harbour. Village centre; live-works. Private development.



Kelvin Grove Urban Village Kelvin Grove, Brisbane, QLD



University integration, a dense mixed use centre and diverse housing. Qld Dept of Housing in lead role.



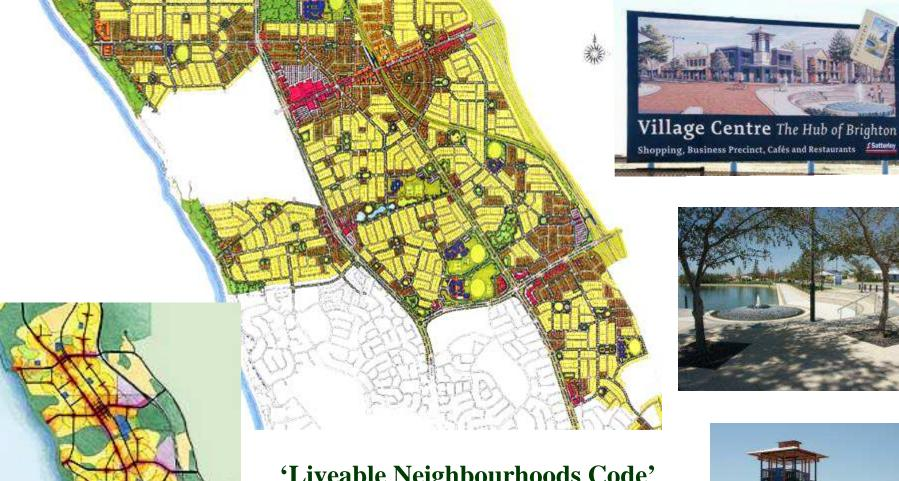


Australian New Urbanism - An Overview of Progress

Urban Extensions

Brighton

NW Growth Corridor. Perth. WA



'Liveable Neighbourhoods Code' urban extension with village centre, future rail route and mixed use Brighton Town Centre

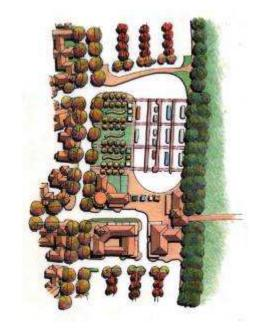




Clarkson, North-west Corridor, Perth, WA

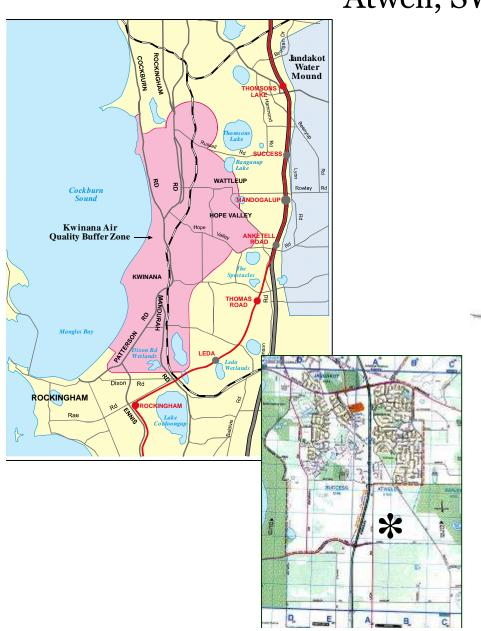
Transit-oriented urban village at recently-opened Clarkson Station. Rail being extended well in advance of freeway.

Nearby Ocean Quays Town Centre is a main street hybrid, with street front development expanding. Council and Landcorp key players.



Harvest Lakes

Atwell, SW Perth, WA





HIA 'GreenSmart' Village integrated with new Atwell Station on the South West Perth railway.





Wellard SW Perth, WA

Transit-oriented urban extension at new station south of Kwinana on the new Perth SW railway, with village centre and higher density housing.





Lakelands

Mandurah, WA

Transit-oriented mixed use urban extension linked to future station on the new Perth South-west railway. Site has significant drainage challenges/opportunities.



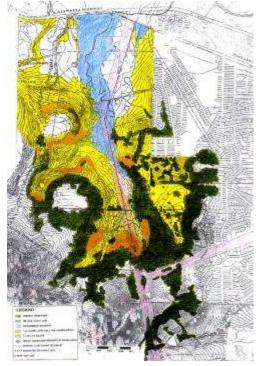
Tullimbar Village Albion Park, Illawarra, NSW



Urban extension with proposed mixed use village centre in a rehabilitated farmland valley. Private development-led.

Relatively dense with extensive use of rear

lanes.







South Hoxton Park Liverpool, NSW

Council-led structure plan to catalyse a Smart Growth outcome to urbanising a collection of small rural parcels. Major village centre proposed.







Eynesbury Melton, VIC

New township for around 8000 people, integrated with golf courses and historic farm. Unique situation where urban development approval was linked to solving a Melton Sewerage Treatment Plant effluent disposal problem. Model water reuse project.







Australian New Urbanism - An Overview of Progress

New Mixed Use Street-based Town Centres



Gungahlin Canberra, ACT





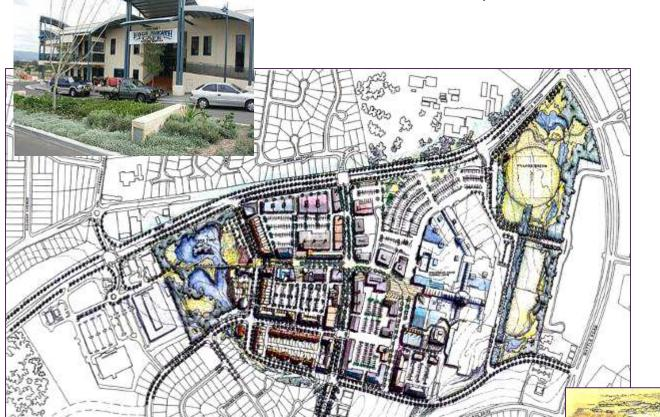
New street-based town centre, and new relatively-dense 'inner suburbs'. Led by an ACT Development Authority.





Shellharbour Town Centre

Shellharbour, NSW





Creating a street-based town centre for Shellharbour by linking up two distant retail stand-alone centres. Mixed uses are gradually being constructed along the new street. Cinemas and restaurants are completed. Pub commencing.

Rouse Hill NW Sydney, NSW

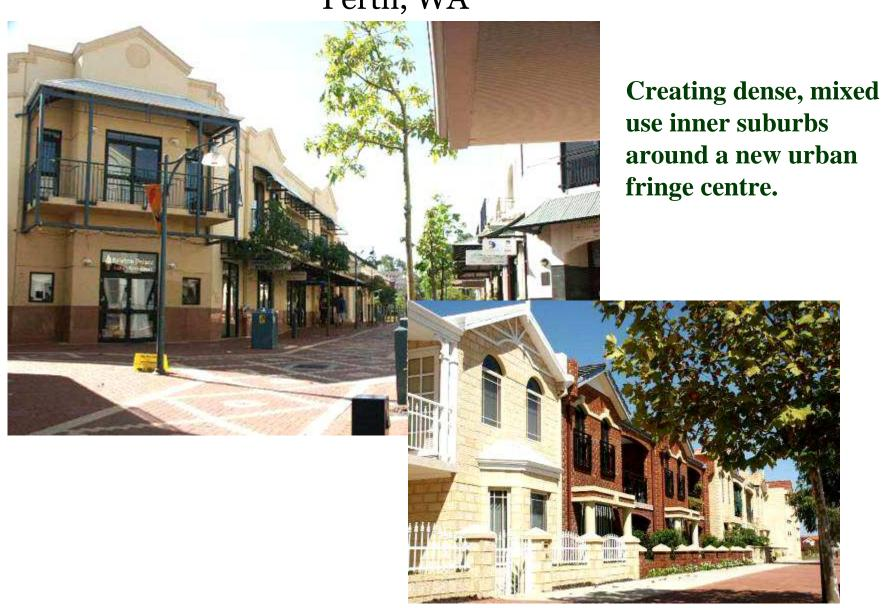




Street-based mixed use regional centre proposed to serve new urban growth in Sydney's North-west Sector. State government-owned site.



Joondalup City Centre Perth, WA



Point Cook Town Centre

Western Melbourne, VIC




Australian New Urbanism - An Overview of Progress

Urban Centre Regeneration

Kogarah Town Centre Southern Sydney, NSW

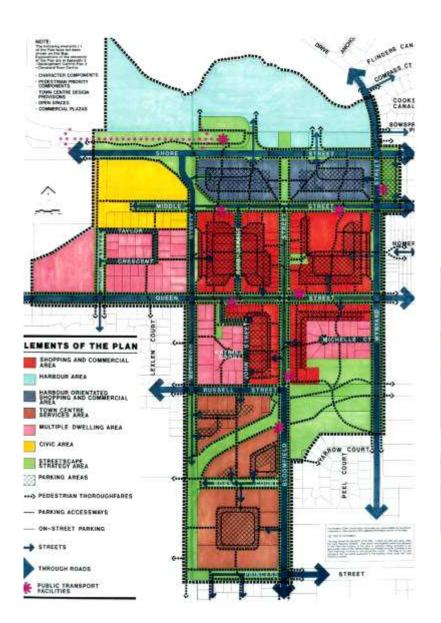
Major revitalisation of middle-ring town centre. Catalysed by redevelopment of a Council car park to a five-storey mixed use development focussed around a new town square. Leading design demonstration of energy and water efficiency.







Cleveland Town Centre Brisbane, QLD

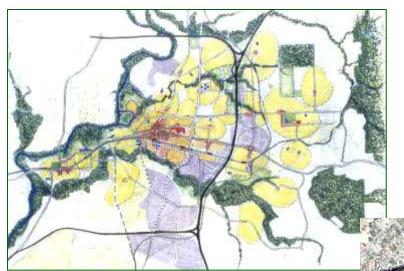


Main street improvement program and regeneration linking town centre to station and waterfront. New library and plaza.



Midland Central

Midland, WA



Comprehensive urban regeneration program to regional centre badly-affected by decline of the Industrial economy and by arterial roads. Redevelopment Authority operating.





Gosnells Town Centre

Perth, WA



Council-led redevelopment of centre badly affected by low amenity, car-based highway strip development.




Australian New Urbanism - An Overview of Progress

Government Codes, Strategies and Policies

Liveable Neighbourhoods Code

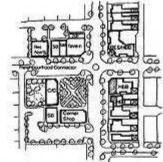
State-wide Code, WA



www.wapc.wa.gov.au

Code Design Elements

- E1. Community Design
- **E2.** Movement Network
- E3. Lot Layout
- E4. Public Parkland
- E5. Urban Water Management
- E6. Utilities
- E7. Activity Centres
 - & Employment
- E8. Schools



8.1 Centre locused around a small cark or olives



8.2 Centre on a street segment where two streets come together as one, to focus sufficient traffic movement an activity (sdapted from Tullenbah Village; NSW)



 Centre suited to framing views, such as the ocean (adapted from Jindee pretminary concept)

Figure 6: Typical larger neighbourhood centre layouts

CNU 2001 Charter Award winner

Urban Land Release

Western Sydney, NSW



CNU 2005 Charter Award winner

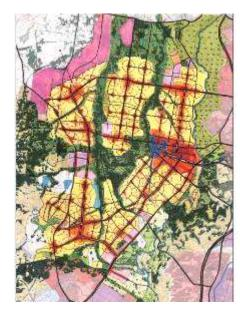
State Government-led large-scale sustainable regional planning initiative for two new major city regions.

Growth Centres
Commission established;
innovative infrastructure
funding mechanisms set
up; mixed use transitsupportive development
must be delivered.

Plan shows innovative balance between habitat preservation and efficient urban form.







Key Features of Australian New Urbanism relative to USA

- More focus on systemic improvement than on 'gem'-projects
- Stronger planning culture
- Strong role of State Governments in city growth management
- State government planning policies now supportive almost everywhere
- Strong role of Government Land Agencies and redevelopment Authorities in most innovative projects
- Good inner suburbs, with mixed use and transit, and high property values

Key Challenges for Australian New Urbanism

- Finding a better balance between 'green/blue' conservation and efficient urban structure.
- Continuing battles against conservative Local and State Government engineering standards 'land slop'!
- Making real progress towards increased residential density, under increased political resistance.
- 'The Long Emergency' and the likely need for radical and rapid change to urban development in response to oil supply challenges.



Asydney